### ARTICLE

ECOSPHERE

Check for updates

Coastal and Marine Ecology

## Tiger reefs: Self-organized regular patterns in deep-sea cold-water coral reefs

Anna-Selma van der Kaaden<sup>1,2</sup> | Sandra R. Maier<sup>1,3</sup> | Koen Siteur<sup>4</sup> Laurence H. De Clippele<sup>5</sup> | Johan van de Koppel<sup>1,6</sup> | Sam J. Purkis<sup>7</sup> | Max Rietkerk<sup>2</sup> | Karline Soetaert<sup>1</sup> | Dick van Oevelen<sup>1</sup>

#### Correspondence

Anna-Selma van der Kaaden Email: annavanderkaaden@gmail.com

#### Present address

Laurence H. De Clippele, School of Biodiversity, One Health & Veterinary Medicine, The University of Glasgow, Glasgow, UK.

#### Funding information

European Union, Grant/Award Number: 818123; Greenland Research Council; NASA, Grant/Award Number: 20-BIODIV20-0108; Royal Dutch Institute for Sea Research; the Netherlands Organisation for Scientific Research (NWO), Grant/Award Number: 863.11.012; Utrecht University

Handling Editor: Hunter S. Lenihan

#### Abstract

Complexity theory predicts that self-organized, regularly patterned ecosystems store more biomass and are more resilient than spatially uniform systems. Self-organized ecosystems are well-known from the terrestrial realm, with "tiger bushes" being the archetypical example and mussel beds and tropical coral reefs the marine examples. We here identify regular spatial patterns in cold-water coral reefs (nicknamed "tiger reefs") from video transects and argue that these are likely the result of self-organization. We used variograms and Lomb-Scargle analysis of seven annotated video transects to analyze spatial patterns in live coral and dead coral (i.e., skeletal remains) cover at the Logachev coral mound province (NE Atlantic Ocean) and found regular spatial patterns with length scales between 62 and 523 m in live and dead coral distribution along these transects that point to self-organization of cold-water coral reefs. Self-organization theory shows that self-organized ecosystems can withstand large environmental changes by adjusting their spatial configuration. We found indications that cold-water corals can similarly adjust their spatial configuration, possibly providing resilience in the face of climate change. Dead coral framework remains in the environment for extended periods of time, providing a template for spatial patterns that facilitates live coral recovery. The notion of regular spatial patterns in cold-water coral reefs is interesting for cold-water coral restoration, as transplantation will be more successful when it follows the patterns that are naturally present. This finding also

This is an open access article under the terms of the Creative Commons Attribution License, which permits use, distribution and reproduction in any medium, provided the original work is properly cited.

© 2023 The Authors. Ecosphere published by Wiley Periodicals LLC on behalf of The Ecological Society of America.



<sup>&</sup>lt;sup>1</sup>Department of Estuarine and Delta Systems, NIOZ Royal Netherlands Institute for Sea Research, Yerseke, The Netherlands

<sup>&</sup>lt;sup>2</sup>Department of Environmental Sciences, Copernicus Institute for Sustainable Development, Utrecht University, Utrecht, The Netherlands

<sup>&</sup>lt;sup>3</sup>Greenland Climate Research Centre, Greenland Institute of Natural Resources, Nuuk, Greenland

<sup>&</sup>lt;sup>4</sup>RIVM National Institute for Public Health and the Environment, Bilthoven, The Netherlands

<sup>&</sup>lt;sup>5</sup>School of Geosciences, Grant Institute, The University of Edinburgh, Edinburgh, UK

<sup>&</sup>lt;sup>6</sup>Conservation Ecology Group, Groningen Institute for Evolutionary Life Sciences, University of Groningen, Groningen, The Netherlands

<sup>&</sup>lt;sup>7</sup>Department of Marine Geosciences, Rosenstiel School of Marine, Atmospheric, and Earth Science (RSMAS), University of Miami, Miami, Florida, USA

underlines that anthropogenic effects such as ocean acidification and bottom trawling that destroy the dead coral template undermine cold-water coral resilience. Differences in the pattern periodicities of live and dead coral cover further present an interesting new angle to investigate past and present environmental conditions in cold-water coral reefs.

#### **KEYWORDS**

cold-water coral reefs, deep sea, ecosystem engineering, feedbacks, self-organization, spatial ecology

#### INTRODUCTION

Framework-forming cold-water corals are ecosystem engineers (Jones et al., 1997) that increase their own food supply by affecting local currents (de Froe et al., 2022; Soetaert et al., 2016). With their dendritic skeletons, corals attenuate and slow down the currents around, within, and behind a coral patch, thus promoting turbulence in their lee (Bartzke et al., 2021; Hennige et al., 2021; Mienis et al., 2019). These flow modifications increase the rate at which coral polyps can filter food particles from the water column (Corbera et al., 2022; Hennige et al., 2021) and increase sediment deposition within the patch, stabilizing the coral framework and stimulating coral reef formation (Bartzke et al., 2021; Douarin et al., 2014; Wang et al., 2021). Downstream of a coral reef, the water is depleted of food particles (Corbera et al., 2022; Wagner et al., 2011), and around a coral reef, erosive scouring can negatively affect reef formation (Huvenne et al., 2009; Lim et al., 2018).

These ecosystem engineering mechanisms act on different spatial scales. The positive effects on coral growth as described above are effective on a small spatial scale, that is, at or within the coral framework, while negative effects act at a larger spatial scale (Corbera et al., 2022; van der Kaaden et al., 2020). When an organism affects its own growth differently at distinct spatial scales by the so-called "scale-dependent feedbacks," this can give rise to regular spatial patterns in the distribution of the organism, that is, "spatial self-organization" (Rietkerk & van de Koppel, 2008).

Suggestions of spatial pattern formation in cold-water coral reefs exist (Correa et al., 2012; van der Kaaden et al., 2020) but have not yet been formally demonstrated because of the challenges of obtaining spatial data in the deep sea. The deep sea, defined as the ocean below 200-m depth, is void of light, has a low temperature, high pressures, and strongly reduced food availability (Ramirez-Llodra et al., 2010). Nonetheless, framework-forming cold-water corals somehow acquire enough resources to build extensive reefs on the seafloor that are important biodiversity hotspots in the deep sea (Buhl-Mortensen et al., 2010; Henry & Roberts, 2007).

Ecosystem-wide patterns in natural systems may arise due to local-scale interactions between organisms and their environment, a process referred to as "self-organization" (Camazine et al., 2001). The formation of regular patterns allows an organism to grow at resource conditions that are insufficient to sustain a full cover of the organism. Pattern formation further provides an organism with a means to adjust gradually to changing environmental conditions (Bastiaansen et al., 2020; Rietkerk et al., 2021). However, regular spatial patterns can also signal the existence of an alternative, degraded stable state where the organism is absent, and recolonization is nearly impossible (Rietkerk et al., 2004). The ecosystem can tip between such patterned and bare uniform states after a large enough disturbance to its biomass and/or because of environmental conditions changing relatively fast (Rietkerk et al., 2004; Siteur et al., 2016). Such tipping events, to a state where cold-water coral reef formation is not possible, are known from geological history (e.g., Douarin et al., 2014; Hebbeln et al., 2019).

Currently, the oceans are changing at unprecedented rates, and the cold-water coral reef habitat is predicted to be reduced by 30%-79% by 2100 (Morato et al., 2020), which begs the question whether tipping points will occur in cold-water coral reef systems. Cold-water coral reefs, however, currently cope with highly variable environmental conditions (Findlay et al., 2013; Maier et al., 2019, 2020) and seem to be able to adapt to adverse local environmental conditions (Hebbeln et al., 2019; Kurman et al., 2017; Morrison et al., 2011). Predicting how these important ecosystems will respond to global change (e.g., ocean warming and acidification) and other anthropogenic stressors (e.g., bottom trawling) is vital. Investigating the cold-water coral ecosystem from the perspective of self-organization theory can increase our understanding of their expected response to global change and shed light on cold-water coral food supply and resource use.

The archetypical example of an ecological self-organized system is "tiger bushes," that is, vegetation-forming bands in arid conditions. Other examples from the terrestrial

ECOSPHERE 3 of 17

realm include peatlands (Eppinga et al., 2008) and dunes (Nield & Baas, 2009) and examples from the marine environment include mussel beds (van de Koppel et al., 2005), tropical coral reefs (Schlager & Purkis, 2015), and benthic diatoms (van de Vijsel et al., 2020). Self-organization is a ubiquitous, well-developed theory that, when applicable to a certain system, sheds light on many complex properties of that system. We here investigate regular pattern formation in cold-water coral reefs and interpret this system in light of self-organization theory.

We use video-transect observations and (geo-)statistical tools to investigate regular pattern formation in cold-water coral reefs. The videos were recorded along seven transects in the Logachev coral mound province, North-East Atlantic (De Clippele et al., 2021; Maier et al., 2021b). We analyzed whether reef cover shows regular spatial patterns that are indicative of self-organization by creating variograms at different spatial scales and using spectral analysis via Lomb-Scargle periodograms.

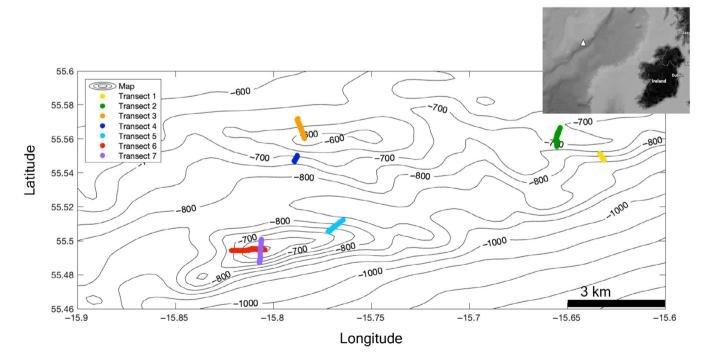
#### **METHODS**

#### Site description


The Logachev coral mound province is located on the southeast Rockall Bank margin, west of Ireland, and consists of cold-water coral mound clusters situated between 600- and 1100-m water depth. For this study, annotated video frames were used from seven transects on various mounds (Figure 1): transects 1–6 from De Clippele et al. (2021) and transect 7 from Maier et al. (2021a, 2021b).

#### Video-transect observation data

Video transects 1-6 were recorded between 600- and 850-m with the remotely operated vehicle "Holland-I" during the Changing Oceans Expedition 2012 cruise 073 (Roberts & Shipboard Party, 2013). From the high-definition videos, 1196 video frames were manually annotated for live coral, dead coral (i.e., the skeletal remains), coral rubble, sediment, rocks, and other substrates (see De Clippele et al., 2021 for more details). Transect 7 was taken between 600- and 700-m water depth with the Hopper camera frame deployed from the RV Pelagia cruise 64PE360 in October 2012, from which 192 video frames were annotated for the cover of live coral, dead coral (less degraded and more degraded framework), coral rubble, sediment, rocks, sponges, and other substrates (see Maier et al., 2021a, 2021b for more details). From the images, we used the benthic cover (in percentage [%]) of live reef-forming corals ("live coral") and dead coral framework ("dead coral") for our analyses. See Figure 2 for an example of three consecutive annotated images.



**FIGURE 1** Map of part of the Logachev cold-water coral mound province with the seven transects. The inset in the top right shows the location of the Logachev coral mound province (white triangle).



**FIGURE 2** Three examples of consecutive images (<8 m apart) from transect 7 with (A, B) high reef cover (98.8%), (C, D) low reef cover (0.0%), and (E, F) intermediate reef cover (24.4%) with the annotated images (on the right), based on Maier et al. (2021a, 2021b). The laser dots in the images are 30 cm apart. The images were taken from the *RV Pelagia* cruise 64PE360 in October 2012. ©2012 Furu Mienis, The Royal Dutch Institute for Sea Research (NIOZ).

#### Geo-statistical analyses

We investigated whether regular spatial patterns exist in the placement of live and dead cold-water coral framework and live + dead framework ("reef") as well as in the topography (as recorded by the ship) along the transects using variograms and Lomb-Scargle periodograms (Radeloff et al., 2000; Rietkerk et al., 2000). Variograms depict the variance of data points at certain lag distance intervals. Since data points close to one another typically share more characteristics than data points separated by greater distance, variograms typically increase with increasing lag distance interval. A dip in the variogram at a certain lag distance interval indicates that the environment becomes more similar again after that distance from most data points. Any dip in a variogram therefore indicates that data points become more similar again after a typical distance, that is, the length scale. Since a variogram shows the variance at a certain distance from all data points along the transect, a dip in variance suggests a regular pattern. Variograms were produced for the entire transect length (from transects 1 to 7: 568, 1565,

3215, 1223, 1022, 1682, 1564 m) and for transect sections (see next).

The transects ran perpendicular to the bathymetry contour lines, that is, between mound foot and summit, crossing different depths (Figure 1), so patterns in reef cover might change along a cold-water coral mound due to, for example, water depth. To investigate whether regular patterns change along a transect, we also divided the transects into partly overlapping sections of about 600 m (568–606 m). From transects 1–7, the transects were divided into 1, 3, 7, 3, 2, 3, and 3 sections, respectively (Figure 3).

The regularity of the patterns was further investigated using Lomb-Scargle periodograms. Lomb-Scargle periodograms are similar in concept to Fourier transforms, which have been used in comparable studies to identify regularity in coral reef patterns (Davis & Chojnacki, 2017; Purkis et al., 2015; Sous et al., 2020), and have the advantage that they can be used on irregularly spaced data points. Fast Fourier transforms, by contrast, demand regularly spaced data points. The Lomb-Scargle periodogram fits sine functions to the

ECOSPHERE 5 of 17

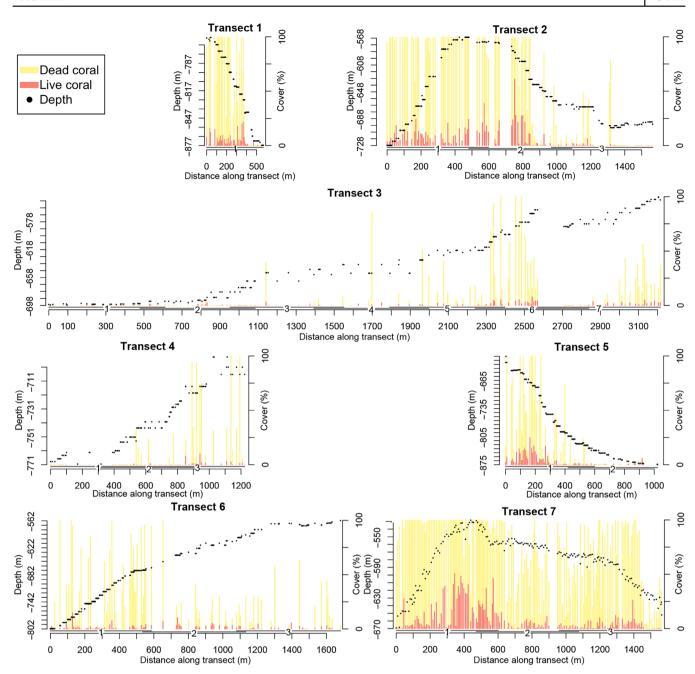


FIGURE 3 Stacked barplots show dead and live coral cover (in percent of the annotated image) of the seven transects. Each bar represents one annotated video frame. Note that for visibility, only frames at >5.5 m distance apart are shown. Black dots show the transect depth (left *y*-axis). Sections are indicated below the bars, on the *x*-axis.

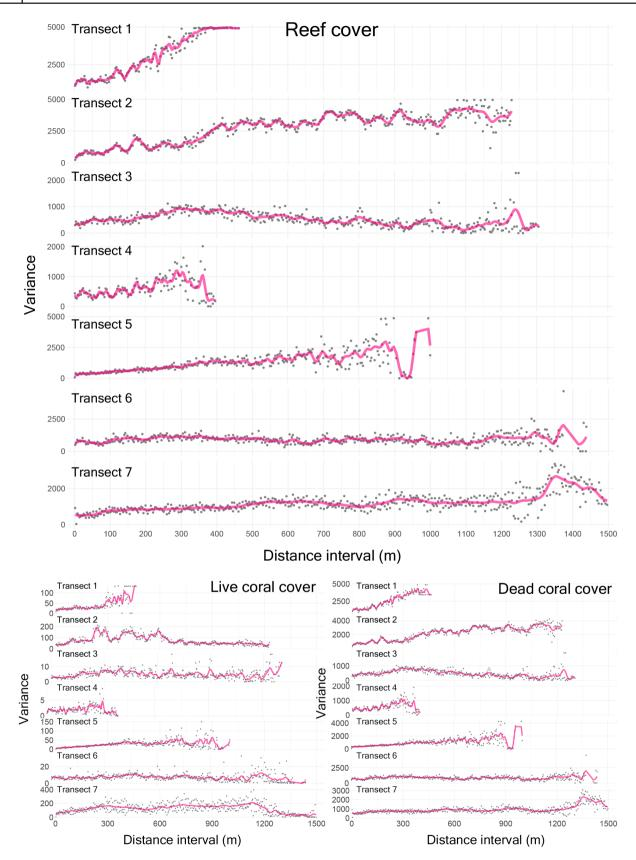
data and extracts the frequencies that are significantly present in the data (VanderPlas, 2018). Significance (p < 0.05) levels of frequency peaks were calculated using the Lomb package in R from 1000 randomized transect(-section)s. We fitted sine waves of a maximum length scale of 2000 m, since frequencies that can be linked to regular pattern formation will be well below 2000 m (see next section). Lomb–Scargle analysis might thus identify length scales that are longer than the transect length.

Lomb–Scargle periodograms typically use a single dimension, often "time." Transects are positioned with latitudinal and longitudinal coordinates and are thus two-dimensional. For the individual data points, we therefore used the distance between the data points as "time"-dimension into the Lomb–Scargle analysis (i.e., the *x*-axis of Figure 3). For the variograms, we used the lag distance interval (i.e., the *x*-axis of Figure 4) as "time"-dimension into the Lomb–Scargle analyses. We detrended the variograms prior to the Lomb–Scargle

21508925, 2023, 10, Downloaded

com/doi/10.1002/ecs2.4654 by Utrecht University Library, Wiley Online Library on [19/10/2023]. See the Terms

are governed by the applicable Creative Commons



**FIGURE 4** Variograms depict the variance in coral reef (live + dead coral) cover between data points at an increasing distance interval for the seven transects (from top to bottom). Variograms for live and dead coral cover on the seven transects are also shown. Note that the maximum distance between two data points, that is, the maximum value on the *x*-axis, is not necessarily the same as the transect distance in Figure 3. The red line depicts a fitted polynomial to highlight the general trend.

ECOSPHERE 7 of 17

analysis to remove the increasing trend that is typical of variograms. Detrending the data before producing the variogram gave only few minor differences in significant frequencies.

### Interpreting regular patterns in deep-sea coral reefs

We will now discuss how we determine which of the results can be confidently linked to regular patterns in the reefs, considering the advantages and drawbacks of various analyses. We investigate whether regular patterns are present in the cover of live and dead cold-water corals on the seafloor. In addition, we analyze the living and dead coral cover together ("reef" cover) since a layer of dead framework is often present beneath the living corals (Hennige et al., 2021; Maier et al., 2021a, 2021b), and image annotations for "live" coral therefore likely also incorporate "dead" coral. We will thus interpret periodicities in dead coral cover but not live coral cover as a pattern in the dead coral framework and not in the living corals. A periodicity in live coral cover, however, does not exclude that there is a similar periodicity in dead coral cover.

We further analyze the depth as recorded by the ship, since any regular patterns in cold-water coral reefs should similarly be found in the topography. Ship depth measurements, however, will not have been in exactly the same location as the video recordings and might be influenced by ship movements. A periodicity in seafloor topography can thus serve as an additional argument for regular pattern formation, but we will only interpret a periodicity in the seafloor topography as a regular pattern in the reef if we find similar periodicities in coral cover.

Periodicities found in the Lomb–Scargle analysis at wavelengths shorter than 10 m can indicate a regular pattern at that length scale but might also correspond to the spacing chosen in the variograms or to the distance between annotated video frames (VanderPlas, 2018). Significant periodicities at half or more of the length of a transect cannot be interpreted as a regular pattern with confidence as they do not cover a recurring pattern and more likely reflect that (live) reef cover is generally higher toward mound summits (Freiwald, 2002; Lim et al., 2017; Roberts et al., 2005). We therefore ignore periodicities at length scales shorter than 10 m and longer than half the transect length, as we cannot confidently link those patterns to real regular patterns in reef cover.

Regular patterns can more easily be picked up on longer transects (Davis & Chojnacki, 2017), but pattern periodicities might change with depth, so we

complemented the analysis of entire transects with the analysis of transect sections. Lomb-Scargle analyses on the raw data will probably provide the best evidence for a regular pattern in reef cover, but only work well when the transect is relatively straight. We thus interpret periodicities in the raw data as a regular pattern, provided that the transect was relatively straight, which can easily be seen by the difference between the raw transect length and variogram length (Table 1). Since regular patterns might be missed on a straight transect when they are regular in another direction than the transect, we complement the analysis of the raw data with the variograms.

Variograms provide a measure for regularity in all directions and do not require a straight transect, but results from variograms should be interpreted as a regular pattern with care (Radeloff et al., 2000). In the variograms, we interpret periodicities as a regular pattern when the length scale is larger than 10 m and shorter than half of the transect length. For the transect sections, we interpret some periodicities above half of the section length as a regular pattern when similar periodicities were found on the entire transect or on other sections.

#### RESULTS

Dead and live coral reef cover were found to vary together: dead coral cover is typically high when live coral cover is high and low when live coral cover is low (Spearman correlation coefficient  $r_{\rm S}=0.66$ ,  $p<1\times10^{-15}$ ; Figure 3). Live corals with dead coral framework can together be seen as the "reef" (see Figure 2 for an example of three consecutive video frames with high, low, and intermediate reef cover). A typical trend in reef cover is not evident in the raw data, but reef cover does seem to fluctuate along the transect.

Variograms show that these fluctuations are regular patterns in reef cover (Figure 4), as the variance between data points oscillates on all transects. The variance in reef cover also typically increases as the distance between data points increases, except for transects 3 and 6. On transect 3, variance increases in the first 300 m, and then decreases, and on transect 6, variance is more constant. Variograms for dead coral cover are very similar to the variograms for reef cover. The variograms for live coral cover are different from the variograms for reef cover but also show fluctuations on all transects. Variograms for live coral cover do not show a general increase with increasing distance interval, except for transect 1.

Lomb-Scargle analysis identified regular patterns in topography, reef cover, and dead and live coral cover for

**TABLE 1** Peaks identified by Lomb-Scargle analyses of the raw transect data (raw) and variograms (vgm) for the seafloor topography (depth), reef cover (live + dead coral cover), dead coral cover, and live coral cover.

Transect or section	Data type	Length (m)	Peaks identified by Lomb-Scargle analysis			
			Depth	Reef cover	Dead coral	Live coral
Transect 1	raw	568	568	568	568	
	vgm	463	222, 444	444		444
Transect 2	raw	1565	782, 1565	1565	1565	1565
	vgm	1228	1224	<b>175</b> , <b>306</b> , 1224	<b>175</b> , <b>306</b> , 1224	<b>153</b> , <b>175</b> , 612
2.1	raw	597	597	75, 199	<b>75</b> , <b>199</b>	100
	vgm	461	<b>154</b> , 230, 461	77	<b>77</b> , 230	461
2.2	raw	606	606	606	606	606
	vgm	481	<b>79</b> , <b>159</b> , 476	476		476
2.3	raw	597	<b>149</b> , 597			
	vgm	425	<b>208</b> , 416			
Transect 3	raw	3215	201, 643, 1607	643, 804	643	643, 804
	vgm	1305	321, <b>429</b> , 643, 1286	<b>429</b> , 643, 1286	<b>429</b> , 643, 1286	1286
3.1	raw	610				
	vgm	396	<b>77</b> , 387	65, 77		
3.2	raw	605	605			
	vgm	181	45	179		179
3.3	raw	598				
	vgm	146	71			
3.4	raw	604	101			
	vgm	119	115			
3.5	raw	604	302, 604			
	vgm	255	251			
3.6	raw	597	299, 597	597	597	597
	vgm	429	211, 422	211, 422	211, 422	422
3.7	raw	645	323, 645	645	645	
	vgm	375	<b>185</b> , 370	<b>185</b> , 370	<b>185</b> , 370	370
Transect 4	raw	1223	1223			
	vgm	397	388	388	388	388
4.1	raw	598	299			
	vgm	191	187			
4.2	raw	602	602			
	vgm	310	101, 302			
4.3	raw	595	595			
	vgm	225	219	219	219	
Transect 5	raw	1022	511, 1022	511, 1022	1022	511, 1022
	vgm	1001	223, 297, 892			892
5.1	raw	598	598	598	598	598
	vgm	585	<b>262</b> , 523	262	262	<b>262</b> , 523
5.2	raw	601	127, 300, 601			
	vgm	574	102, 169, <b>254</b>			

ECOSPHERE 9 of 17

TABLE 1 (Continued)

Transect or	Data		Peaks identified by Lomb-Scargle analysis			
section	type	Length (m)	Depth	Reef cover	Dead coral	Live coral
Transect 6	raw	1682	561, 841, 1682			
	vgm	1438	<b>523</b> , 1046	349	349	523
6.1	raw	586	586	586	586	
	vgm	681	493			62
6.2	raw	598	37, 75, 85, 100, 149, 199, 598			
	vgm	385	144, <b>287</b>	287	287	
6.3	raw	602	301, 602			
	vgm	495	179, <b>358</b>		358	
Transect 7	raw	1564	782, 1564	<b>391</b> , 1564	<b>391</b> , 1564	782, 1564
	vgm	1537	769, 1538	220, <b>256</b> , <b>308</b> , <b>385</b> , <b>513</b> , 769	5, <b>256</b> , <b>385</b> , <b>513</b> , 769, 1538	5, 9, 769, 1538
7.1	raw	600	600		600	600
	vgm	585	8, 9, 581			5, 9
7.2	raw	603	201			302
	vgm	600	<b>300</b> , 600	7, 600	7	5, 9
7.3	raw	604	9, 604			
	vgm	594	593	593	593	593

*Note*: Peaks are in terms of length scales (in meters). Peaks that can be associated with confidence to regular patterns appear in boldface. Blank cells indicate that no regular patterns were found for this type of data in the analyses.

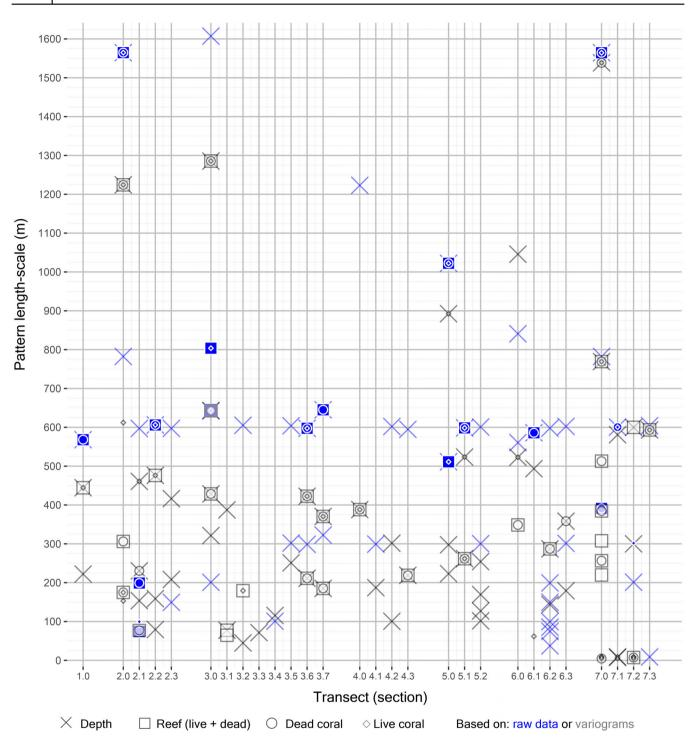
all transects, with length scales of 5-1607 m (Table 1 and Figure 5). When analyzing 600-m long, partly overlapping transect sections, Lomb-Scargle analysis identified regular patterns in all transects. Given the restrictions of the various analyses (as outlined in the *Methods*), we found periodicities that can be interpreted as a regular pattern in coral reefs on transects 2, 3, 5, 6, and 7 at length scales between 62 and 523 m (Table 1 and Figure 6). Typical length scales are around 70 m (transects 2, 3, and 6), 160 m (transect 2), 200 m (transects 2 and 3), 280 m (transects 2, 5, 6, and 7), 390 m (transects 3 and 7), and 510 m (transects 6 and 7). So, similar length scales are found at different transects, and different length scales are found on the same transects. In some instances, the periodicity of the dead framework is double that of the living corals (transect 2 and transect section 2.1) or the periodicity of the living corals is double that of the dead framework (transect section 3.6 and transect 6). Hence, both the variograms and Lomb-Scargle analysis support the notion of regular spatial patterns in reef cover at multiple wavelengths.

In addition to the transects, we analyzed regular pattern formation in 168 images from transect 7 with a maximum diameter of 4.5 m. We downscaled the image resolution by a quarter and created variograms from 0 to 4.5 m at intervals of 0.05 m for live and dead coral cover, and reef (live + dead) coral cover. Following the same protocol as outlined for the transects, we identified regular patterns at length scales between 0.69 and 1.12 m in 11 images (Appendix S1: Figure S1). Regular patterns at these scales might be related to coral morphology, which is beyond the scope of the present paper (but see e.g., De Clippele, Huvenne, et al., 2017; Hennige et al., 2021; Monismith, 2007). We did not extend the analysis to include more images since only few images displayed convincing regular patterns (based on our interpretation as outlined in *Methods*), and the patterns are likely formed through different mechanisms than the reefs.

#### DISCUSSION

#### Regular patterns in cold-water coral reefs

We show that reef cover on several transects (2, 3, 5, 6, and 7) on cold-water coral mounds display regular spatial patterns at length scales between 62 and 523 m (Table 1 and Figure 6). Transects 1 and 4 either do not have regular patterns or were too short for the identification of such patterns. The length scales found in this study compare

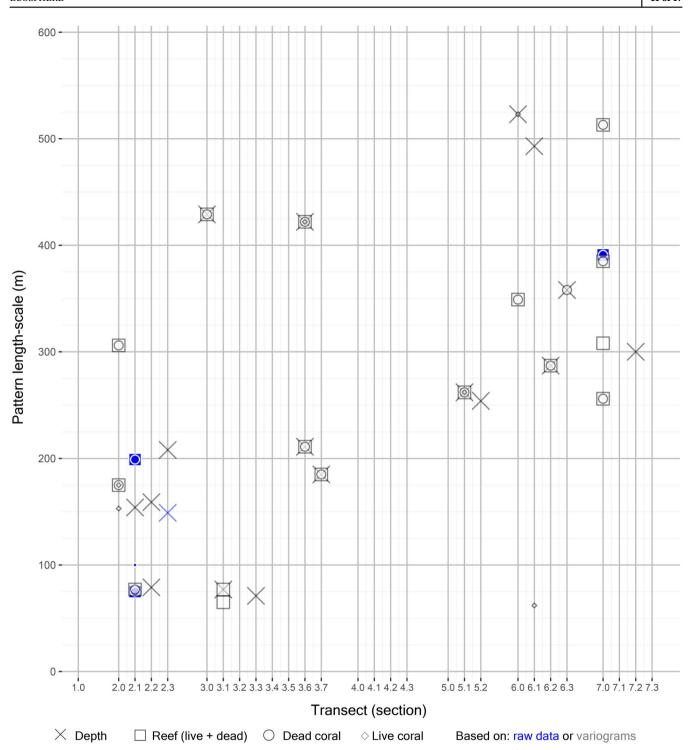


**FIGURE 5** All peaks as identified by Lomb–Scargle analysis of the raw data or variograms of the seafloor topography (depth), coral reef cover (live + dead corals), dead coral cover, and live coral cover. The peaks are organized by entire transects (1–7) and transect sections (2.1, 2.2, 2.3, 3.1, etc.) on the *x*-axis. The *y*-axis shows the peak length scale.

well with reports from other studies. For example, Correa et al. (2012) identified regular cold-water coral ridges at length scales between 50 and 200 m, which is similar to regular cold-water coral ridges reported by Matos et al. (2017). De Clippele, Gafeira, et al. (2017) found that cold-water corals cluster into mini mounds of 13–108 m in size. Cold-water coral reefs presented in Bøe et al. (2016)

form ridges that are spaced apart about 400 m, and Cathalot et al. (2015) present aligned cold-water coral reefs of 120 m in width that grow into the prevailing current, similarly to bands of arid vegetation. We thus hypothesize that the cold-water coral reefs on the coral mounds at Logachev cold-water coral mound province form regular bands or (aligned) clusters (as in Bøe et al., 2016; Cathalot

ECOSPHERE 11 of 17



**FIGURE 6** Similar to Figure 5, but this figure displays only the peaks identified by the Lomb–Scargle analysis of the raw data or variograms that can be associated with regular patterns in the seafloor topography, coral reef cover (live + dead corals), dead coral cover, and live coral cover.

et al., 2015; Correa et al., 2012; Matos et al., 2017), although patterns may also be as patches (as in De Clippele, Gafeira, et al., 2017).

In agreement with ecosystem engineering and self-organization theory, the regularity in the configuration of cold-water coral reefs on the seafloor provides observational affirmation that cold-water corals are ecosystem engineers that organize themselves by modifying their local environment. An alternative hypothesis for the explanation of regular patterns in cold-water coral reefs is that the corals simply follow specified, non-engineered environmental conditions. One such

condition could be antecedent topography with regular patterns, such as karst or sand waves. Antecedent karst can be ruled out because the coral mounds in this study area are biogenic (Mienis et al., 2006; van der Land et al., 2014), and regular patterns in karst are not easily detected by analyses such as ours (Davis & Chojnacki, 2017). The colonization of sand waves is also unlikely as cold-water corals need a hard substrate to settle. The colonization would also likely change the morphology of the sand wave by fixing the sand, as is the case for vegetation on dunes (Tsoar & Blumberg, 2002), so self-organization processes would take over after initial settlement.

Known environmental conditions that restrict the occurrence of reef-forming cold-water corals are aragonite saturation, temperature, and oxygen (Barbosa et al., 2020; da Costa Portilho-Ramos et al., 2022; Davies et al., 2008; Davies & Guinotte, 2011). Aragonite saturation, temperature, and oxygen will, however, not vary regularly on length scales at which regular patterns are found in this study, so these environmental factors are unlikely explanations for the observed patterns. Currents and organic matter availability are important for cold-water coral occurrence (da Costa Portilho-Ramos et al., 2022; De Clippele et al., 2021) but are also modified by coral reef presence, as demonstrated by observational, experimental, and modeling studies (e.g., Bartzke et al., 2021; Corbera et al., 2022; Davies et al., 2009; Soetaert et al., 2016; Wagner et al., 2011). We suggest that the regular patterns found in the cold-water coral reefs at the Logachev cold-water coral mound province are the result of self-organization. In analogy with the archetypical example of self-organized tiger bushes in the terrestrial realm, we refer to the regular reef patterns as "tiger reefs." Next, we will discuss how these regular patterns in cold-water coral reefs at Logachev cold-water coral mound province link to self-organization theory.

## Mechanisms for self-organization in deep-sea corals

Interestingly, variance in reef cover on transects 2, 5, and 7 oscillates but also steadily increases with increasing distance interval. This suggests that reef cover displays regular patterns on those transects, while overall reef cover changes steadily. Cold-water corals largely depend on the capture of sinking organic matter produced in the sunlit upper ocean (de Froe et al., 2022; Duineveld et al., 2007), meaning that their main food source is generally limited in the deep sea (Cathalot et al., 2015; Hennige et al., 2021; Soetaert et al., 2016). Several explanations already exist for the conundrum of highly productive reefs under seemingly food-limited conditions (Cathalot et al., 2015; van Oevelen et al., 2009). For example, cold-water corals

typically occur at locations of increased export production (da Costa Portilho-Ramos et al., 2022; Maier et al., 2023; Wienberg & Titschack, 2017). Self-organization in cold-water coral reefs can be an additional explanation for how cold-water coral reefs can maintain a high productivity with many associated fauna in the deep sea, or simply an emergent characteristic of cold-water coral ecosystems.

Regular patterns in ecosystems typically arise when resource inputs are too low to sustain a homogenous cover of, for example, vegetation, mussels, or corals (Rietkerk & van de Koppel, 2008). By engineering their environment, ecosystem engineers can extract resources from a broader area to improve their conditions only locally, giving rise to regular patterns in their spatial configuration (Bastiaansen et al., 2020; Rietkerk & van de Koppel, 2008). In this patterned state, ecosystem engineers, such as corals, can be present under environmental conditions that would not otherwise sustain their growth. Resource depletion through filter feeding by the inhabitants of cold-water coral reefs (van Oevelen et al., 2009; Wagner et al., 2011) is thus a likely mechanism for self-organization in cold-water coral reefs. Other mechanisms than resource depletion that provide a negative feedback at some distance of the reefs can also be responsible for regular pattern formation in cold-water coral reefs (Rietkerk & van de Koppel, 2008). Such mechanisms most likely would be related to hydrodynamic processes, as cold-water coral reefs are known to affect the hydrodynamics and vice versa (Corbera et al., 2022).

The length scale of the regular reef pattern might be coupled to the scale at which the negative feedbacks act, as theory shows that the length scale of a self-organized pattern adjusts as environmental conditions worsen (Rietkerk et al., 2004; Rietkerk & van de Koppel, 2008). Recent advances in self-organization theory, however, show that many different pattern configurations can exist for similar environmental conditions and similar pattern configurations can exist under different environmental conditions (Bastiaansen et al., 2018; Rietkerk et al., 2021; Siteur et al., 2014). Next, we will discuss how the length scales that we found in the cold-water coral reefs at Logachev cold-water coral mound province might relate to the different concepts known from self-organization theory.

### Self-organized ecosystems can evade tipping points

In terrestrial arid ecosystems, vegetation forms bands ("tiger bushes") as it captures water that runs over sloping ground, depleting the soil behind the band and leaving it

ECOSPHERE 13 of 17

unsuitable for vegetation growth. Depending on ground slope (i.e., resource input), the vegetation bands can be further apart and wider, or closer together and smaller (i.e., have different periodicities; Bastiaansen et al., 2018; Siteur et al., 2014). Live and dead coral framework often occur together (Figure 3), and on transect 2, section 3.6, and section 5.1, the living corals indeed displayed the same pattern configuration as the dead coral framework. On transect 2 and in section 2.1, however, the periodicity of the dead framework was double that of the living corals, which can happen when living corals die in the center of a reef patch or band (as described by Wilson, 1979 and observed on mini-mounds by De Clippele, Gafeira, et al., 2017; Lim et al., 2017). This suggests that the configuration of living cold-water corals can be smaller or wider, perhaps in response to environmental changes or disturbances, as theory predicts for self-organized ecosystems (Bastiaansen et al., 2018; Rietkerk et al., 2021; Siteur et al., 2014).

Historically, self-organized regular patterns in arid vegetation were thought to indicate that the ecosystem could suddenly change from a vegetated to a bare state (Rietkerk et al., 2004). However, recent work shows that tiger bushes can withstand large long-term environmental changes and recover after short-term disturbances through gradual adjustments to their pattern configuration (Bastiaansen et al., 2020; Rietkerk et al., 2021). Cold-water coral reefs might similarly be able to adjust gradually to environmental changes, so we hypothesize that they would respond as follows to changing environmental conditions: When resource input decreases or stress increases, the center of a living reef band would die off, allowing two thinner reef bands to survive and causing a change in the periodicity of the spatial pattern. As environmental conditions improve, resource inputs can sustain broader reef bands, allowing the living reef to expand again, causing another change in the periodicity of the spatial pattern.

#### System history: A template for patterns

Self-organized systems can be very difficult to restore after a large disturbance to the organism's biomass, because the system functioning depends on the history of the formed interactions (so-called "hysteresis"; Dizon & Yap, 2006; Rietkerk et al., 2004). However, when a template for regular spatial patterns exists, restoration of self-organized systems after a disturbance can be more successful (Berghuis et al., 2020; Colden et al., 2016; De Paoli et al., 2017). The live corals likely actively form reefs through self-organization, while the corals beneath the living reef die, creating a habitat of dead coral framework (Cathalot et al., 2015; De Clippele, Gafeira, et al., 2017; Hennige et al., 2021; Maier et al., 2021b) that has

the same pattern configuration. The dead framework further provides hard substrate for settlement and propagation of living corals (Lim et al., 2018; Vertino et al., 2010), thus acting as a template for regular spatial patterns. The spatial configuration maintained by the dead coral framework can thus provide resilience to cold-water coral reefs by increasing the chance of successful recovery and recolonization of living corals after disturbances.

Unfortunately, ocean acidification dissolves the dead coral framework (Hennige et al., 2020) and anthropogenic activities such as bottom trawling (Huvenne et al., 2016) can destroy the template patterns. Since regular patterns can only return through self-organization of the living corals, destroying the existing pattern template possibly causes irreversible damage to the cold-water coral ecosystem. Furthermore, despite high cost and complex logistics, cold-water coral reef restoration in the form of transplantation of cold-water corals is being increasingly considered as a method of conservation intervention (Danovaro et al., 2021; Montseny et al., 2020). We suggest that the efficacy of such restoration efforts is more likely to be successful when reefs are transplanted (on artificial structures) following the regular patterns that are naturally present (Berghuis et al., 2020; Colden et al., 2016; De Paoli et al., 2017; Silliman et al., 2015).

# Evaluating the impact of climate change on cold-water coral reefs using regular patterns

The engineering ability of self-organizing ecosystem engineers allows them to adjust gradually to environmental conditions, providing resilience in the face of environmental change (Rietkerk et al., 2021). But to adjust gradually to changing environmental conditions, organisms must be able to propagate "freely," which, in the case of cold-water corals, could be hampered by the dead coral framework that is essentially immobile. This immobility, or "system history," causes the self-organized patterns to persist under changing environmental conditions until a critical point. At this critical point the current configuration of the living system cannot be sustained, and it suddenly switches to another configuration (Bastiaansen et al., 2020; Siteur et al., 2014). This new configuration typically has double the periodicity of the old configuration (so-called "period doubling"). For cold-water corals, this would imply that the periodicity of the living reef is expected to double while the periodicity of the dead coral framework remains unaltered.

On transect section 3.6 and transect 6, the periodicity of the pattern of the living reef was double that of the

pattern of the dead coral framework, which could be an indication of period doubling. In systems where the underlying environmental conditions are spatially heterogenous, as would be expected on a cold-water coral mound with significant depth-differences, self-organized systems also typically react to environmental changes by sudden large adjustments to their pattern periodicity (Bastiaansen et al., 2022). Differences in the pattern periodicity of living cold-water corals as compared with the dead coral framework, especially when the periodicity is (almost) double that of the dead framework, can thus be a sign that the ecosystem is currently experiencing worse environmental conditions than in the past. Analyzing the regular patterns in live and dead cold-water coral cover can therefore provide an interesting angle when investigating the impact of environmental changes on a cold-water coral ecosystem.

#### CONCLUSION AND OUTLOOK

In this paper, we present evidence for the existence of regular (periodic) spatial patterns in cold-water coral reefs that are likely the result of self-organization through scale-dependent feedbacks between cold-water coral reefs and their environment. Food depletion downstream and around cold-water coral reefs is a likely mechanism for self-organization. Characteristics of self-organized systems, well-established for terrestrial and shallow-water examples, likely also apply to cold-water coral ecosystems: Regular pattern formation might provide a means by which the cold-water corals can adjust gradually to environmental change.

Self-organized systems can adjust to environmental change by reorganizing their spatial configuration. We found indications that cold-water corals might similarly adjust their spatial configuration to the environmental conditions. The immobile dead framework underneath the living corals further acts as a template for pattern formation, which increases the chance of recovery of live corals after disturbances. However, ocean acidification and anthropogenic activities such as bottom trawling that remove the reminiscent spatial reef patterns are detrimental for cold-water coral resilience and undermine the chances for cold-water coral recovery. Differences in the pattern periodicities of live and dead coral cover also present an interesting new angle to investigate past and present environmental conditions at cold-water coral reefs.

#### ACKNOWLEDGMENTS

This research has been made possible due to collaborative funding between the Royal Dutch Institute for Sea Research and Utrecht University. Sandra R. Maier was

funded by the Greenland Research Council. Sam J. Purkis was funded by NASA ROSES Biodiversity award 20-BIODIV20-0108, MarineVERSE, 20-BIODIV20-0108. Laurence H. De Clippele was funded by European Union's Horizon 2020 research and innovation program under grant agreement No. 818123 (iAtlantic). This research reflects the authors' views, and the European Union is not responsible for any use that may be made of the information it contains. Funding for video collection was provided by the Netherlands Organization for Scientific Research NWO-VENI grant 863.11.012.

#### CONFLICT OF INTEREST STATEMENT

The authors declare no conflicts of interest.

#### DATA AVAILABILITY STATEMENT

Data from Maier et al. (2021a, 2021b) are available from Zenodo: https://zenodo.org/record/4076147. Data from De Clippele et al. (2021, 2023) are available from Pangaea: https://doi.pangaea.de/10.1594/PANGAEA.959612.

#### ORCID

Anna-Selma van der Kaaden https://orcid.org/0000-0002-8814-1822

#### REFERENCES

- Barbosa, R. V., A. J. Davies, and P. Y. G. Sumida. 2020. "Habitat Suitability and Environmental Niche Comparison of Cold-Water Coral Species along the Brazilian Continental Margin." Deep Sea Research Part I: Oceanographic Research Papers 155: 103147.
- Bartzke, G., L. Siemann, R. Büssing, P. Nardone, K. Koll, D. Hebbeln, and K. Huhn. 2021. "Investigating the Prevailing Hydrodynamics around a Cold-Water Coral Colony Using a Physical and a Numerical Approach." Frontiers in Marine Science 8: 1–17.
- Bastiaansen, R., H. A. Dijkstra, and A. S. von der Heydt. 2022. "Fragmented Tipping in a Spatially Heterogeneous World." *Environmental Research Letters* 17: 045006.
- Bastiaansen, R., A. Doelman, M. B. Eppinga, and M. Rietkerk. 2020. "The Effect of Climate Change on the Resilience of Ecosystems with Adaptive Spatial Pattern Formation." *Ecology Letters* 23: 414–429.
- Bastiaansen, R., O. Jaïbi, V. Deblauwe, M. B. Eppinga, K. Siteur,
  E. Siero, S. Mermoz, A. Bouvet, A. Doelman, and M. Rietkerk.
  2018. "Multistability of Model and Real Dryland Ecosystems through Spatial Self-Organization." Proceedings of the National Academy of Sciences of the United States of America 115: 11256–61.
- Berghuis, P. M. J., Á. G. Mayor, M. Rietkerk, and M. Baudena. 2020. "More Is Not Necessarily Better: The Role of Cover and Spatial Organization of Resource Sinks in the Restoration of Patchy Drylands." *Journal of Arid Environments* 183: 104282.
- Bøe, R., V. K. Bellec, M. F. J. Dolan, P. Buhl-Mortensen, L. Rise, and L. Buhl-Mortensen. 2016. "Cold-Water Coral Reefs in the Hola Glacial Trough off Vesterålen, North Norway." In *Atlas*

ECOSPHERE 15 of 17

- of Submarine Glacial Landforms: Modern, Quaternary and Ancient, Vol 46, edited by J. A. Dowdeswell, M. Canals, M. Jakobsson, B. J. Todd, E. K. Dowdeswell, and K. A. Hogan, 309–310. London: Geological Society, London, Memoirs.
- Buhl-Mortensen, L., A. Vanreusel, A. J. Gooday, L. A. Levin, I. G.
  Priede, P. Buhl-Mortensen, H. Gheerardyn, N. J. King, and M. Raes. 2010. "Biological Structures as a Source of Habitat Heterogeneity and Biodiversity on the Deep Ocean Margins." Marine Ecology 31: 21–50.
- Camazine, S., J.-L. Deneubourg, N. R. Franks, J. Sneyd, G. Theraulaz, and E. Bonabeau. 2001. Self-Organization in Biological Systems, 1st ed. Princeton, NJ: Princeton University Press.
- Cathalot, C., D. Van Oevelen, T. J. S. Cox, T. Kutti, M. Lavaleye,
  G. Duineveld, and F. J. R. Meysman. 2015. "Cold-Water Coral Reefs and Adjacent Sponge Grounds: Hotspots of Benthic Respiration and Organic Carbon Cycling in the Deep Sea."
  Frontiers in Marine Science 2: 1–12.
- Colden, A. M., K. A. Fall, G. M. Cartwright, and C. T. Friedrichs. 2016. "Sediment Suspension and Deposition across Restored Oyster Reefs of Varying Orientation to Flow: Implications for Restoration." *Estuaries and Coasts* 39: 1435–48.
- Corbera, G., C. Lo Iacono, G. Simarro, J. Grinyó, S. Ambroso, V. A. I. Huvenne, F. Mienis, et al. 2022. "Local-Scale Feedbacks Influencing Cold-Water Coral Growth and Subsequent Reef Formation." Scientific Reports 12: 20389.
- Correa, T. B. S., G. P. Eberli, M. Grasmueck, J. K. Reed, and A. M. S. Correa. 2012. "Genesis and Morphology of Cold-Water Coral Ridges in a Unidirectional Current Regime." *Marine Geology* 326–328: 14–27.
- da Costa Portilho-Ramos, R., J. Titschack, C. Wienberg, M. G. S. Rojas, Y. Yokoyama, and D. Hebbeln. 2022. "Major Environmental Drivers Determining Life and Death of Cold-Water Corals through Time." PLoS Biology 20: e3001628.
- Danovaro, R., J. Aronson, R. Cimino, C. Gambi, P. V. R. Snelgrove, and C. van Dover. 2021. "Marine Ecosystem Restoration in a Changing Ocean." *Restoration Ecology* 29: e13432.
- Davies, A. J., G. C. A. Duineveld, M. S. S. Lavaleye, M. J. N. Bergman, H. van Haren, and J. M. Roberts. 2009. "Downwelling and Deep-Water Bottom Currents as Food Supply Mechanisms to the Cold-Water Coral Lophelia pertusa (Scleractinia) at the Mingulay Reef Complex." Limnology & Oceanography 54: 620–29.
- Davies, A. J., and J. M. Guinotte. 2011. "Global Habitat Suitability for Framework-Forming Cold-Water Corals." *PLoS One* 6: e18483.
- Davies, A. J., M. Wisshak, J. C. Orr, and J. Murray Roberts. 2008. "Predicting Suitable Habitat for the Cold-Water Coral Lophelia pertusa (Scleractinia)." Deep-Sea Research Part I: Oceanographic Research Papers 55: 1048–62.
- Davis, J. D., and J. D. Chojnacki. 2017. "Two-Dimensional Discrete Fourier Transform Analysis of Karst and Coral Reef Morphologies." *Transactions in GIS* 21: 521–545.
- De Clippele, L. H., J. Gafeira, K. Robert, S. Hennige, M. S. Lavaleye, G. C. A. Duineveld, V. A. I. Huvenne, and J. M. Roberts. 2017. "Using Novel Acoustic and Visual Mapping Tools to Predict the Small-Scale Spatial Distribution of Live Biogenic Reef Framework in Cold-Water Coral Habitats." Coral Reefs 36: 255–268.
- De Clippele, L. H., V. A. I. Huvenne, C. Orejas, T. Lundälv, A. Fox, S. J. Hennige, and J. M. Roberts. 2017. "The Effect of Local Hydrodynamics on the Spatial Extent and Morphology of

- Cold-Water Coral Habitats at Tisler Reef, Norway." *Coral Reefs* 37: 253.
- De Clippele, L. H., A. S. van der Kaaden, S. R. Maier, E. de Froe, and J. M. Roberts. 2021. "Biomass Mapping for an Improved Understanding of the Contribution of Cold-Water Coral Carbonate Mounds to C and N Cycling." Frontiers in Marine Science 8: 721062.
- De Clippele, L. H., A.-S. van der Kaaden, S. R. Maier, E. de Froe, and M. J. Roberts. 2023. "Environmental Data and Image Area Measurements of Different Substrate Types Extracted from Video Transects Recorded in the Logachev Cold-Water Coral Mound Province." https://doi.org/10.1594/PANGAEA.959612.
- de Froe, E., S. R. Maier, H. G. Horn, G. A. Wolff, S. Blackbird, C. Mohn, M. Schultz, et al. 2022. "Hydrography and Food Distribution during a Tidal Cycle above a Cold-Water Coral Mound." *Deep-Sea Research Part I* 189: 103854.
- De Paoli, H., T. Van Der Heide, A. Van Den Berg, B. R. Silliman, P. M. J. Herman, and J. Van De Koppel. 2017. "Behavioral Self-Organization Underlies the Resilience of a Coastal Ecosystem." Proceedings of the National Academy of Sciences of the United States of America 114: 8035–40.
- Dizon, R. T., and H. T. Yap. 2006. "Understanding Coral Reefs as Complex Systems: Degradation and Prospects for Recovery." *Scientia Marina* 70: 219–226.
- Douarin, M., D. J. Sinclair, M. Elliot, L.-A. Henry, D. Long, F. Mitchison, and J. M. Roberts. 2014. "Changes in Fossil Assemblage in Sediment Cores from Mingulay Reef Complex (NE Atlantic): Implications for Coral Reef Build-Up." *Deep-Sea Research Part II* 99: 286–296.
- Duineveld, G. C. A., M. S. S. Lavaleye, M. J. N. Bergman, H. de Stigter, and F. Mienis. 2007. "Trophic Structure of a Cold-Water Coral Mound Community (Rockall Bank, NE Atlantic) in Relation to the Near-Bottom Particle Supply and Current Regime." *Bulletin of Marine Science* 81: 449–467.
- Eppinga, M. B., M. Rietkerk, W. Borren, E. D. Lapshina, W. Bleuten, and M. J. Wassen. 2008. "Regular Surface Patterning of Peatlands: Confronting Theory with Field Data." *Ecosystems* 11: 520–536.
- Findlay, H. S., Y. Artioli, J. Moreno Navas, S. J. Hennige, L. C. Wicks, V. A. I. Huvenne, E. M. S. Woodward, and J. M. Roberts. 2013. "Tidal Downwelling and Implications for the Carbon Biogeochemistry of Cold-Water Corals in Relation to Future Ocean Acidification and Warming." Global Change Biology 19: 2708–19.
- Freiwald, A. 2002. "Reef-Forming Cold-Water Corals." In *Ocean Margin Systems*, edited by G. Wefer, D. Billett, D. Hebbeln, B. B. Jørgensen, M. Schlüter, and T. C. E. Weering, 365–385. Berlin: Springer.
- Hebbeln, D., R. C. Portilho-Ramos, C. Wienberg, and J. Titschack. 2019. "The Fate of Cold-Water Corals in a Changing World: A Geological Perspective." *Frontiers in Marine Science* 6: 1–8.
- Hennige, S. J., A. I. Larsson, C. Orejas, A. Gori, L. H. De Clippele,
  Y. C. Lee, G. Jimeno, K. Georgoulas, N. A. Kamenos, and J. M.
  Roberts. 2021. "Using the Goldilocks Principle to Model Coral Ecosystem Engineering." Proceedings of the Royal Society B: Biological Sciences 288: 20211260.
- Hennige, S. J., U. Wolfram, L. Wickes, F. Murray, J. M. Roberts, N. A. Kamenos, S. Schofield, et al. 2020. "Crumbling Reefs and Cold-Water Coral Habitat Loss in a Future Ocean: Evidence of

"Coralporosis" as an Indicator of Habitat Integrity." Frontiers in Marine Science 7: 668.

- Henry, L. A., and J. M. Roberts. 2007. "Biodiversity and Ecological Composition of Macrobenthos on Cold-Water Coral Mounds and Adjacent Off-Mound Habitat in the Bathyal Porcupine Seabight, NE Atlantic." *Deep-Sea Research Part I: Oceanographic Research Papers* 54: 654–672.
- Huvenne, V. A. I., B. J. Bett, D. G. Masson, T. P. le Bas, and A. J. Wheeler. 2016. "Effectiveness of a Deep-Sea Cold-Water Coral Marine Protected Area, Following Eight Years of Fisheries Closure." Biological Conservation 200: 60–69.
- Huvenne, V. A. I., D. G. Masson, and A. J. Wheeler. 2009. "Sediment Dynamics of a Sandy Contourite: The Sedimentary Context of the Darwin Cold-Water Coral Mounds, Northern Rockall Trough." *International Journal of Earth Sciences* 98: 865–884.
- Jones, C. G., J. H. Lawron, and M. Shachak. 1997. "Positive and Negative Effects of Organisms as Physical Ecosystem Engineers." *Ecology* 78: 1946–57.
- Kurman, M. D., C. E. Gómez, S. E. Georgian, J. J. Lunden, and E. E. Cordes. 2017. "Intra-Specific Variation Reveals Potential for Adaptation to Ocean Acidification in a Cold-Water Coral from the Gulf of Mexico." Frontiers in Marine Science 4: 111.
- Lim, A., V. A. I. Huvenne, A. Vertino, S. Spezzaferri, and A. J. Wheeler. 2018. "New Insights on Coral Mound Development from Groundtruthed High-Resolution ROV-Mounted Multibeam Imaging." *Marine Geology* 403: 225–237.
- Lim, A., A. J. Wheeler, and A. Arnaubec. 2017. "High-Resolution Facies Zonation within a Cold-Water Coral Mound: The Case of the Piddington Mound, Porcupine Seabight, NE Atlantic." *Marine Geology* 390: 120–130.
- Maier, S. R., R. J. Bannister, D. van Oevelen, and T. Kutti. 2020. "Seasonal Controls on the Diet, Metabolic Activity, Tissue Reserves and Growth of the Cold-Water Coral Lophelia pertusa." Coral Reefs 39: 173–187.
- Maier, S. R., S. Brooke, L. H. De Clippele, E. de Froe, A.-S. van der Kaaden, T. Kutti, F. Mienis, and D. van Oevelen. 2023. "On the Paradox of Thriving Cold-Water Coral Reefs in the Food-Limited Deep Sea." *Biological Reviews*. https://doi.org/10. 1111/brv.12976.
- Maier, S. R., T. Kutti, R. J. Bannister, P. van Breugel, P. van Rijswijk, and D. van Oevelen. 2019. "Survival under Conditions of Variable Food Availability: Resource Utilization and Storage in the Cold-Water Coral *Lophelia pertusa*." *Limnology and Oceanography* 64: 1651–71.
- Maier, S. R., F. Mienis, E. de Froe, K. Soetaert, M. Lavaleye, G. Duineveld, O. Beauchard, A.-S. van der Kaaden, B. P. Koch, and D. van Oevelen. 2021a. Raw Data for "Reef Communities Associated with 'Dead' Cold-Water Coral Framework Drive High Resource Retention and Fast Recycling in the Deap Sea." https://doi.org/10.5281/zenodo.4076147.
- Maier, S. R., F. Mienis, E. de Froe, K. Soetaert, M. Lavaleye, G. Duineveld, O. Beauchard, A.-S. van der Kaaden, B. P. Koch, and D. van Oevelen. 2021b. "Reef Communities Associated with 'Dead' Cold-Water Coral Framework Drive Resource Retention and Recycling in the Deep Sea." Deep Sea Research Part I: Oceanographic Research Papers 175: 103574.

- Matos, L., C. Wienberg, J. Titschack, G. Schmiedl, N. Frank, F. Abrantes, M. R. Cunha, and D. Hebbeln. 2017. "Coral Mound Development at the Campeche Cold-Water Coral Province, Southern Gulf of Mexico: Implications of Antarctic Intermediate Water Increased Influence during Interglacials." Marine Geology 392: 53–65.
- Mienis, F., T. J. Bouma, R. Witbaard, D. van Oevelen, and G. C. A. Duineveld. 2019. "Experimental Assessment of the Effects of Cold-Water Coral Patches on Water Flow." *Marine Ecology Progress Series* 609: 101–117.
- Mienis, F., T. van Weering, H. de Haas, H. de Stigter, V. Huvenne, and A. Wheeler. 2006. "Carbonate Mound Development at the SW Rockall Trough Margin Based on High Resolution TOBI and Seismic Recording." *Marine Geology* 233: 1–19.
- Monismith, S. G. G. 2007. "Hydrodynamics of Coral Reefs." *Annual Review of Fluid Mechanics* 39: 37–55.
- Montseny, M., C. Linares, N. Viladrich, P. Capdevila, S. Ambroso, D. Díaz, J. M. Gili, and A. Gori. 2020. "A New Large-Scale and Cost-Effective Restoration Method for Cold-Water Coral Gardens." Aquatic Conservation: Marine and Freshwater Ecosystems 30: 977–987.
- Morato, T., J. M. González-Irusta, C. Dominguez-Carrió, C. L. Wei, A. Davies, A. K. Sweetman, G. H. Taranto, et al. 2020. "Climate-Induced Changes in the Suitable Habitat of Cold-Water Corals and Commercially Important Deep-Sea Fishes in the North Atlantic." Global Change Biology 26: 2181–2202.
- Morrison, C. L., S. W. Ross, M. S. Nizinski, S. Brooke, J. Järnegren, R. G. Waller, R. L. Johnson, and T. L. King. 2011. "Genetic Discontinuity among Regional Populations of *Lophelia pertusa* in the North Atlantic Ocean." *Conservation Genetics* 12: 713–729.
- Nield, J. M., and A. C. W. Baas. 2009. "High Spatial Resolution Data Acquisition for the Geosciences: Kite Aerial Photography." Earth Surface Processes and Landforms 34: 155–161.
- Purkis, S., G. Casini, D. Hunt, and A. Colpaert. 2015. "Morphometric Patterns in Modern Carbonate Platforms Can Be Applied to the Ancient Rock Record: Similarities between Modern Alacranes Reef and Upper Palaeozoic Platforms of the Barents Sea." Sedimentary Geology 321: 49–69.
- Radeloff, V. C., T. F. Miller, H. S. He, and D. J. Mladenoff. 2000. "Periodicity in Spatial Data and Geostatistical Models: Autocorrelation between Patches." *Ecography* 23: 81–91.
- Ramirez-Llodra, E., A. Brandt, R. Danovaro, B. de Mol, E. Escobar, C. R. German, L. A. Levin, et al. 2010. "Deep, Diverse and Definitely Different: Unique Attributes of the World's Largest Ecosystem." *Biogeosciences* 7: 2851–99.
- Rietkerk, M., R. Bastiaansen, S. Banerjee, J. Van De Koppel, M. Baudena, and A. Doelman. 2021. "Evasion of Tipping in Complex Systems through Spatial Pattern Formation." *Science* 169: eabj0359.
- Rietkerk, M., S. C. Dekker, P. C. de Ruiter, and J. van de Koppel. 2004. "Self-Organized Patchiness and Catastrophic Shifts in Ecosystems." *Science* 305: 1926–29.
- Rietkerk, M., P. Ketner, J. Burger, B. Hoorens, and H. Olff. 2000. "Multiscale Soil and Vegetation Patchiness along a Gradient of Herbivore Impact in a Semi-Arid Grazing System in West Africa." *Plant Ecology* 148: 207–224.

ECOSPHERE 17 of 17

Rietkerk, M., and J. van de Koppel. 2008. "Regular Pattern Formation in Real Ecosystems." *Trends in Ecology & Evolution* 23: 169–175.

- Roberts, J. M., and Shipboard Party. 2013. "Changing Oceans Expedition 2012. RRS James Cook 073 Cruise Report." https://www.bodc.ac.uk/resources/inventories/cruise\_inventory/reports/ic073.pdf.
- Roberts, J. M., C. J. Brown, D. Long, and C. R. Bates. 2005. "Acoustic Mapping Using a Multibeam Echosounder Reveals Cold-Water Coral Reefs and Surrounding Habitats." Coral Reefs 24: 654–669.
- Schlager, W., and S. Purkis. 2015. "Reticulate Reef Patterns – Antecedent Karst Versus Self-Organization." Sedimentology 62: 501–515.
- Silliman, B. R., E. Schrack, Q. He, R. Cope, A. Santoni, T. Van Der Heide, R. Jacobi, M. Jacobi, and J. Van De Koppel. 2015. "Facilitation Shifts Paradigms and Can Amplify Coastal Restoration Efforts." *Proceedings of the National Academy of Sciences of the United States of America* 112: 14295–300.
- Siteur, K., M. B. Eppinga, A. Doelman, E. Siero, and M. Rietkerk. 2016. "Ecosystems off Track: Rate-Induced Critical Transitions in Ecological Models." Oikos 125: 1689–99.
- Siteur, K., E. Siero, M. B. Eppinga, J. D. M. Rademacher, A. Doelman, and M. Rietkerk. 2014. "Beyond Turing: The Response of Patterned Ecosystems to Environmental Change." *Ecological Complexity* 20: 81–96.
- Soetaert, K., C. Mohn, A. Rengstorf, A. Grehan, and D. Van Oevelen. 2016. "Ecosystem Engineering Creates a Direct Nutritional Link between 600-m Deep Cold-Water Coral Mounds and Surface Productivity." Scientific Reports 6: 1-9.
- Sous, D., F. Bouchette, E. Doerflinger, S. Meulé, R. Certain, G. Toulemonde, B. Dubarbier, and B. Salvat. 2020. "On the Small-Scale Fractal Geometrical Structure of a Living Coral Reef Barrier." Earth Surface Processes and Landforms 45: 3042–54.
- Tsoar, H., and D. G. Blumberg. 2002. "Formation of Parabolic Dunes from Barchan and Transverse Dunes along Israel's Mediterranean Coast." Earth Surface Processes and Landforms 27: 1147–61.
- van de Koppel, J., M. Rietkerk, N. Dankers, and P. M. J. Herman. 2005. "Scale-Dependent Feedback and Regular Spatial Patterns in Young Mussel Beds." *The American Naturalist* 165: E66–E77.
- van de Vijsel, R. C., J. van Belzen, T. J. Bouma, D. van der Wal, V. Cusseddu, S. J. Purkis, M. Rietkerk, and J. van de Koppel. 2020. "Estuarine Biofilm Patterns: Modern Analogues for Precambrian Self-Organization." *Earth Surface Processes and Landforms* 45: 1141–54.
- van der Kaaden, A.-S., D. van Oevelen, M. Rietkerk, K. Soetaert, and J. van de Koppel. 2020. "Spatial Self-Organization as a New Perspective on Cold-Water Coral Mound Development." *Frontiers in Marine Science* 7: 1–8.

- van der Land, C., M. Eisele, F. Mienis, H. de Haas, D. Hebbeln, J. J. G. Reijmer, and T. C. E. van Weering. 2014. "Carbonate Mound Development in Contrasting Settings on the Irish Margin." *Deep-Sea Research Part II: Topical Studies in Oceanography* 99: 297–306.
- van Oevelen, D., G. Duineveld, M. Lavaleye, F. Mienis, K. Soetaert, and C. H. R. Heip. 2009. "The Cold-Water Coral Community as a Hot Spot for Carbon Cycling on Continental Margins: A Food-Web Analysis from Rockall Bank (Northeast Atlantic)." *Limnology and Oceanography* 54: 1829–44.
- VanderPlas, J. T. 2018. "Understanding the Lomb-Scargle Periodogram." The Astrophysical Journal Supplement Series 236: 16.
- Vertino, A., A. Savini, A. Rosso, I. di Geronimo, F. Mastrototaro, R. Sanfilippo, G. Gay, and G. Etiope. 2010. "Benthic Habitat Characterization and Distribution from Two Representative Sites of the Deep-Water SML Coral Province (Mediterranean)." Deep-Sea Research Part II: Topical Studies in Oceanography 57: 380–396.
- Wagner, H., A. Purser, L. Thomsen, C. C. Jesus, and T. Lundälv. 2011. "Particulate Organic Matter Fluxes and Hydrodynamics at the Tisler Cold-Water Coral Reef." *Journal of Marine Systems* 85: 19–29.
- Wang, H., J. Titschack, C. Wienberg, C. Korpanty, and D. Hebbeln. 2021. "The Importance of Ecological Accommodation Space and Sediment Supply for Cold-Water Coral Mound Formation, a Case Study from the Western Mediterranean Sea." Frontiers in Marine Science 8: 1–14.
- Wienberg, C., and J. Titschack. 2017. "Framework-Forming Scleractinian Cold-Water Corals through Space and Time: A Late Quaternary North Atlantic Perspective." In *Marine Animal Forests*, edited by S. Rossi, 699–732. Cham: Springer International Publishing.
- Wilson, J. B. 1979. "Patch' Development of the Deep-Water Coral Lophelia pertusa (L.) on Rockall Bank." Journal of the Marine Biological Association of the United Kingdom 59: 165–177.

#### SUPPORTING INFORMATION

Additional supporting information can be found online in the Supporting Information section at the end of this article.

How to cite this article: van der Kaaden,
Anna-Selma, Sandra R. Maier, Koen Siteur,
Laurence H. De Clippele, Johan van de Koppel,
Sam J. Purkis, Max Rietkerk, Karline Soetaert, and
Dick van Oevelen. 2023. "Tiger Reefs:
Self-Organized Regular Patterns in Deep-Sea
Cold-Water Coral Reefs." *Ecosphere* 14(10): e4654.
<a href="https://doi.org/10.1002/ecs2.4654">https://doi.org/10.1002/ecs2.4654</a>